

What has happened so far???

- THE RESERVE THE PARTY OF THE PA
- Retained an engineering consultant to develop numerous corridor improvement concepts
- Held numerous internal meetings between DPW, OPED and engineering consultant to review detailed traffic data and set the program for proposed improvements
- ➢ Held three meetings / presentations with smaller advisory committee to present proposed concepts---Last meeting January 5, 2016
- Held two public presentations to present the proposed concepts to a broader audience --- October 6 and tonight!

What is next??

- Submission of necessary material to MassDOT and PVPC for project funding approval
- Begin detailed design drawings to appropriate State standards for review
- ➤ Hold one mandatory MassDOT public hearing at end of 25% design phase
- We will hold additional meeting / presentation throughout design process

What we want to accomplish tonight?

Gain consensus on the general concept – smaller details can be adjusted as the detailed design develops.



- Forest Park Entrance
- Oakland St. / Sumner Avenue Intersection
- Forest Park Pedestrian / Bike Access Improvements
- The "X" West
- The "X" Main Intersection
- The "X" East
- Belmont Avenue Traffic Modification
- Belmont Ave West
- Belmont Ave East
- Signature NeighborhoodSignage / Traffic SignalEquipment / Street Lighting





Forest Park Entrance

- Install a dedicated westbound left hand turn lane into the entrance to Forest Park
- No traffic signal to be installed

Sumner Avenue / Oakland St. Intersection

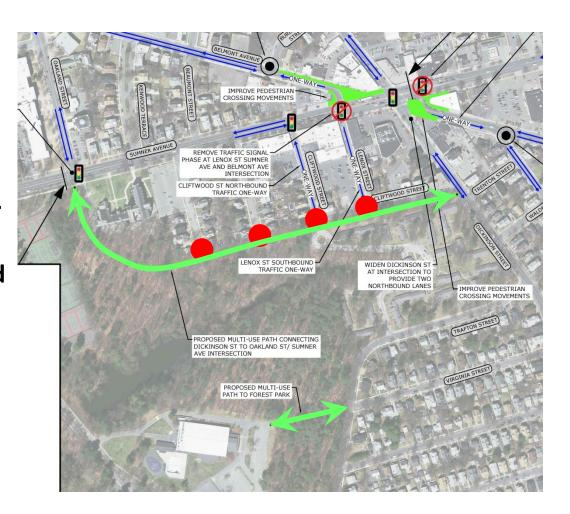
Reconstruct Intersection – Capacity Improvements, Pedestrian Improvements, Bike Lanes on Sumner Ave. New left hand turn lane.



TIESS OS

Forest Park Pedestrian / Bike Access Improvements

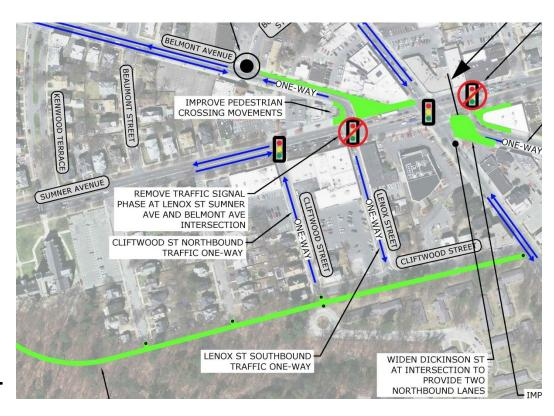
- Multi-use Path Connection from Trafton Road to Cyr Arena area
- Multi-use Path Connection from Oakland St. / Sumner Ave. intersection to Dickenson St. via Cliftwood St.
- Create Bike/Ped gateways at dead end streets
- Need consensus of ParkDept. and ParkCommission





The "X" - West

- Eliminate Traffic Signal at Lenox St. / Sumner Ave.
- Turn Lenox St into a one-way street southbound
- Add a traffic signal at Cliftwood ST. / Sumner Ave. intersection with full pedestrian movements
- Add Pedestrian Crossing at Lenox St.
- Turn Cliftwood Ave. to a oneway street northbound
- Eliminates parking lot cutthrough, better access for Taco Bell

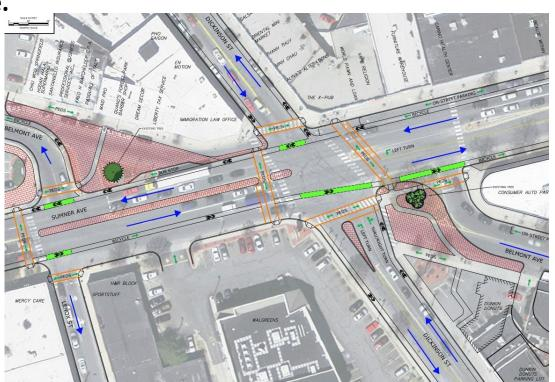


The "X" – Main Intersection

- Reconfigured Central Intersection
- > Add Left-turn from Sumner Ave. westbound to Dickenson St.

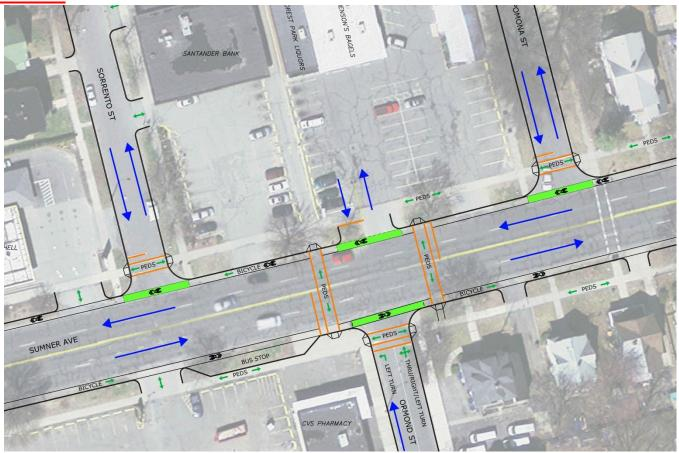
southbound

- Add Left-turn from Dickenson
 St. northbound to Sumner Ave.
 westbound
- Add on-street parking on north side of Sumner Ave.
- Relocate bus stop w/ pull off to the west of the intersection
- Make Belmont Ave. one way out from the "X" and relocate access points
- Creates open space / landscape areas
- Add Bike Lane accommodations throughout project.



The "X" - East

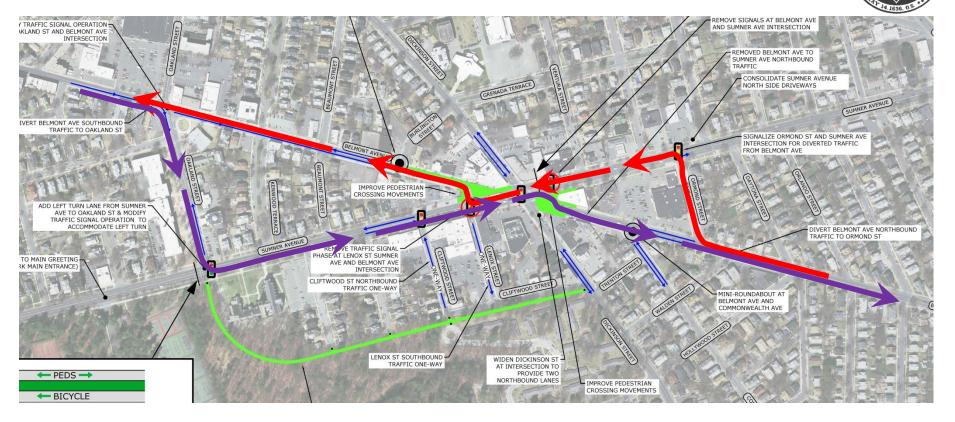




- Ormond St. to be one-way northbound
- New traffic signal at Ormond Ave. / Sumner Ave. intersection with full pedestrian accommodations

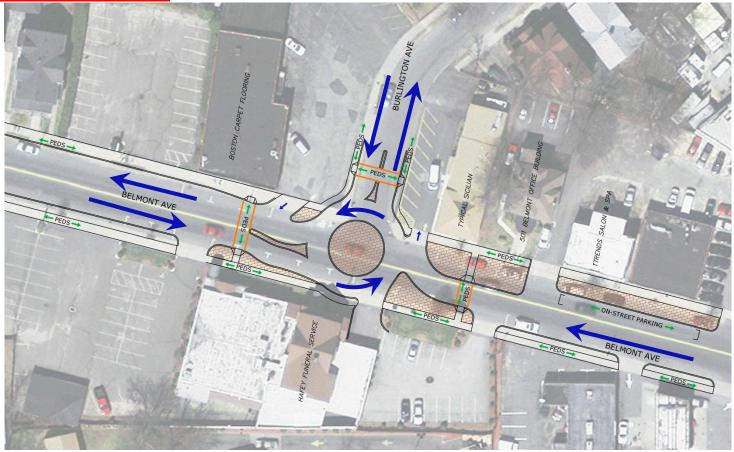
- Create single entrance / exit to Santander Bank, Forest Park Liquors and Benson's Bagels (access to Sorrento St. and Pamona St. to remain)
- **Bike Lanes along Sumner Ave.**

Belmont Ave. Traffic Modification



- Moves intersecting / signal controlled traffic away from the central "X" area
- Creates right-turns off of Sumner
 Ave. that are unsignalized
 creating better flow
- Creates new signalized areas to better control pedestrian movements
- Eliminates existing 3-phase traffic signal

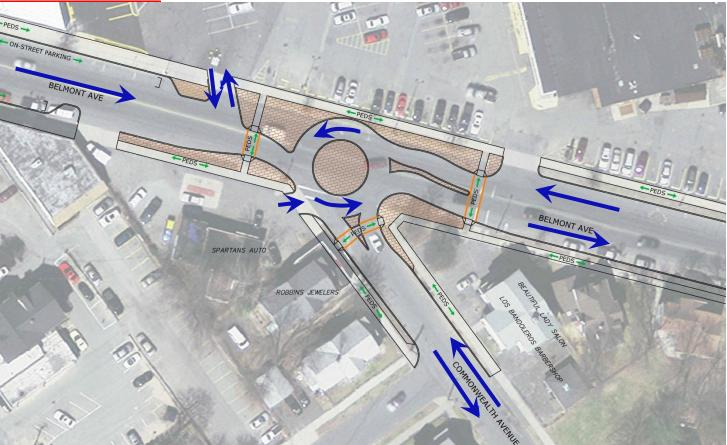
Belmont Ave. - West



- Belmont Ave. One way from the "X"
- Create Roundabout at Burlington Ave. to address one way / two way traffic

- Access to all businesses maintained
- Enhanced tree belt / hardscape& landscape areas
- On street parking

Belmont Ave. - East



- Belmont Ave. One way from the "X"
- Create Roundabout at Commonwealth Ave. to address one way / two way traffic
- Access to all businesses maintained
- Enhanced tree belt / hardscape& landscape areas
- On street parking


Signature Neighborhood Signage











Daytime view of Third Street in 1916.